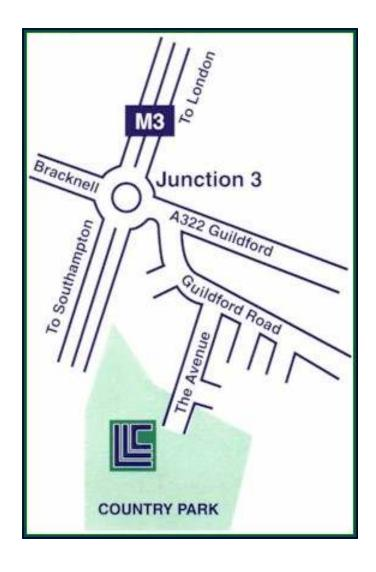


Lightwater Leisure Centre

Lightwater Country Park, The Avenue Lightwater Surrey GU18 5RG

01276 472662 www.lightwaterleisurecentre.co.uk From junction 3 of the M3 take the A322 towards Guildford. Use the right hand lane of the roundabout exit because you must turn immediately right across the dual carriageway into Guildford Road. Take the second right into The Avenue and follow it all the way to the end into the country park. At the park entrance continue to the end until you see the leisure centre.





The Bourne Club

12 Frensham Road Farnham Surrey GU9 8HB

01252 716144 www.bourneclub.co.uk Approaching Farnham from Farnborough on A325 or the Blackwater Valley Relief Road (A331/A31), leave the Shepherd and Flock roundabout by the A31 Farnham bypass towards Alton. After 3/4 mile turn left at traffic lights for Farnham railway station. Turn right before the station and follow road to T-junction at end. Turn left into Firgrove Hill (A287), up a hill and over traffic lights at Ridgeway Road. The entrance to the Bourne Club is then 100 yards on the right.





Crosfields School

Shinfield Road Reading Berkshire RG2 9BL

0118 987 1810 www.crosfields.com Take the A322 north from Lightwater, bypass Bracknell and then onto the A329(M), following the route to the M4 and Reading. Take the exit from the A329(M) towards Winnersh/ Woodley/Earley. Take the A3270, Lower Earley Way, then Shinfield Road (A327). The school is on the right, about half a mile along Shinfield Road, clearly signed.

Alternatively, follow the A30 west out of Camberley, turn right onto the A327 after passing Black-bushe airport and follow it over roundabouts and turnings until it eventually passes over the M4. Immediately after crossing the M4 you come to the Black Boy roundabout.

From the Black Boy roundabout take the A327, Shinfield Road, north towards Reading. The school is clearly signed on the left after about half a mile.

The sports centre is at the south end of the site.





The Ebbisham Club

Eastway Epsom Surrey KT19 8SG

01372 720647 www.ebbisham.com Leave M25 at Junction 9, heading north on the A243 towards Epsom. Turn right onto the B280 (Rushett Lane) at the traffic lights. Follow this road towards Epsom. It becomes Christchurch Road and then West Hill. Look out carefully for Manor Green Road and turn left into it. Watch out for the speed bumps and follow this road all the way to the end. Turn right onto Lower Court Road, then right (twice in succession) onto Pound Lane and finally turn right into the residential Eastway and follow this until you see the club. This avoids the centre of Epsom.

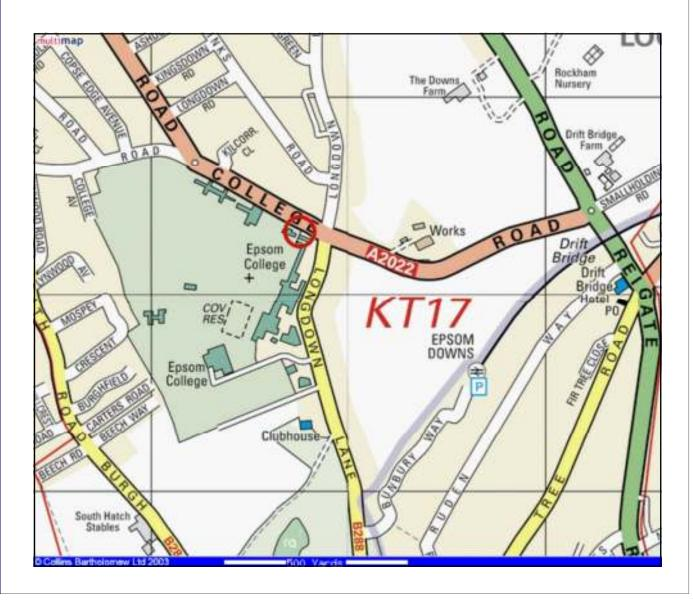




Epsom College

College Road Epsom Surrey KT17 4JQ

01372 821000 www.epsomcollege.org.uk From Epsom town centre take the Upper High Street, Alexandra Road and College Road. You must enter the school grounds via the secondary entrance in Longdown Lane South (B288) - not the main entrance. Then just follow the road to the car park at the end. The sports hall is next to the swimming pool and hockey pitches. Watch out for the speed bumps in the school grounds.



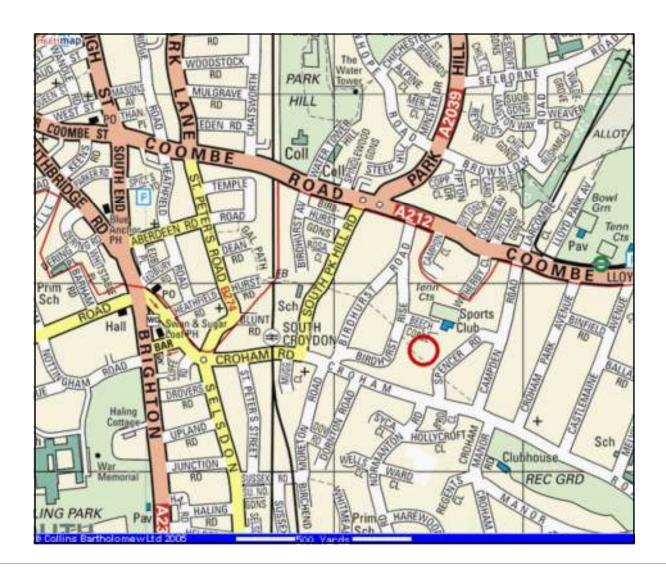


South Croydon Sports Club

Beech Copse Birdhurst Rise, South Croydon Surrey CR2 7ES

0208 688 1782 www.btinternet.com/~southcroydonsc/ Leave the M25 at junction 7/8 heading north for Croydon and London on the A23. Get onto the A235 at Purley, still heading north.

Turn right onto Croham Road then turn left into Birdhurst Road (just past South Croydon railway station) and immediately fork right into Birdhurst Rise and then turn right again into Beech Copse. This is a dead end and the club and car park are at the end of the road.





St Crispin's Leisure Centre

London Road Wokingham Berkshire RG40 1SR

0118 9791066

http://www.1life.co.uk/wokingham-borough-council/st-crispins-leisure-centre/home/

Travel from Lightwater on the A329, past Bracknell and towards Reading. At the Coppid Beech roundabout, where the A329 dual carriageway becomes the A329(M), leave by the sliproad and take the first roundabout exit (A329, London Road), signposted left towards Wokingham.

The leisure centre is just over a mile from the Coppid Beech roundabout, on the left.

On your left you will pass Rances Lane, followed by a set of traffic lights controlling the end of Binfield Road on your right. Immediately after these lights is the entrance to the site which is shared with St Crispin's School.

If you pass a Shell filling station on the left you have gone too far.

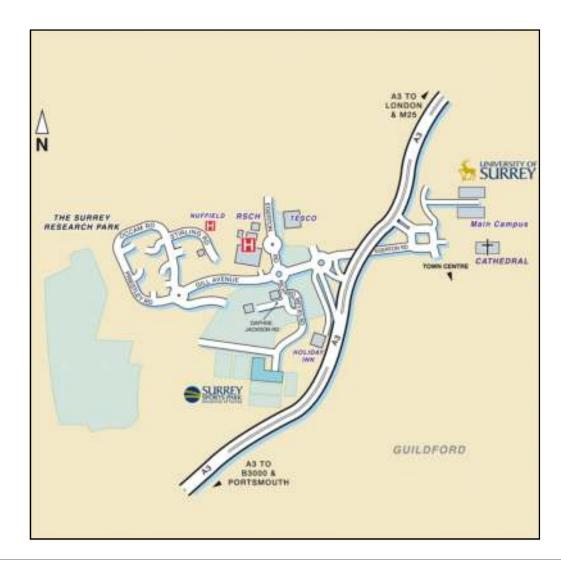




Surrey Sports Park

University of Surrey Richard Meyjes Road Guildford Surrey GU2 7AD

01483 689112 www.surreysportspark.co.uk If approaching on the A322 or A323 from Bagshot or Aldershot, at the A3 roundabout take the exit signed to Portsmouth, and then turn off the A3 at the first exit (signed to the cathedral and university). At the roundabout take the third exit signposted Royal Surrey County Hospital and University, Manor Park. Simply follow the signs to the Royal Surrey County Hospital for approximately a mile, and approach the Varsity Centre on the left. Take the first exit on the mini-roundabout at the entrance of the hospital, signposted Richard Meyjes Road, which leads to the entrance of Surrey Sports Park.

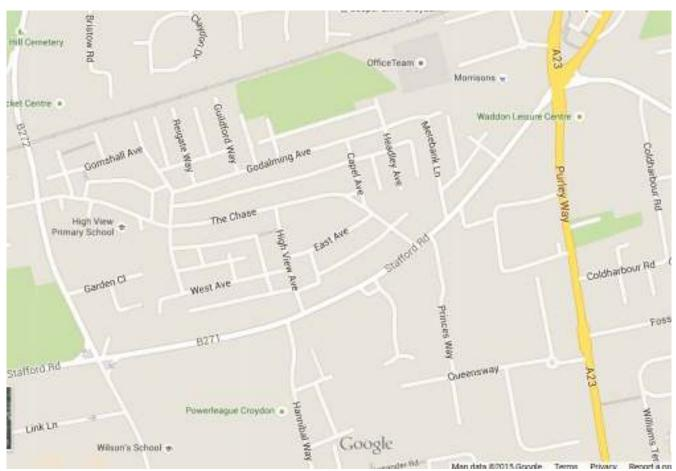




Wilson's School

Mollison Drive Wallington Croydon SM6 9JW

020 8773 4972 www.wilsonsschool.sutton.sch.uk/ Leave the M25 at J7 and join the northbound M23. This soon becomes the A23. Follow the A23 through Coulsdon and Purley. Follow the road to the Five Ways junction at the north end of Purley Way and there turn left at the petrol station into Stafford Road (B271). After passing some houses and an office block, you will see the school grounds on the left. Take the next left filter in Mollison Drive, at the traffic lights.



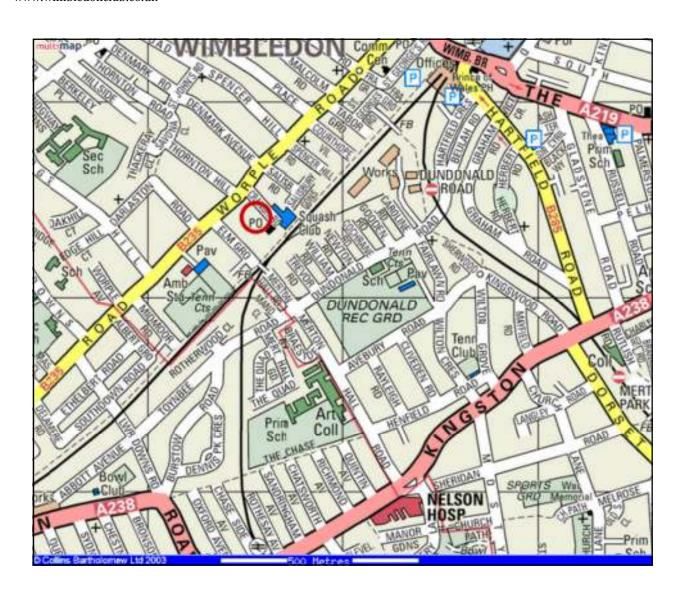




Wimbledon Racquet & Fitness Club

Cranbrook Road London SW19 4HD

020 8947 5806 www.wimbledonclub.co.uk Leave the A3 at the A238 along Bushey Road. Turn left at the traffic lights into Grand Drive. Bear left under the railway bridge, following the road round past the Raynes Park pub onto the B235 Worple Road. Stay on this road for about a mile. Cranbrook Road is the right turn after Elm Grove. The club is at the end on the left, opposite the Royal Mail sorting office.

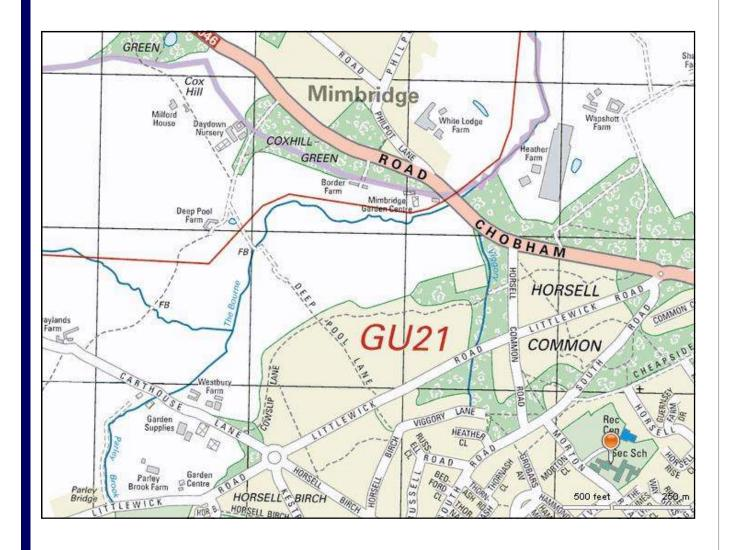




Woking High School

Morton Road Horsell Woking Surrey GU21 4TJ

01483 888447 www.wokinghigh.surrey.sch.uk From the Gordon School roundabout follow the A319 Bagshot Road towards Chobham. At Chobham turn right at the first roundabout into the High Street, then left at the second onto the A3046 Station Road. At the next roundabout about 1.8 miles further on turn right into Littlewick Road and immediately left into South Road. Take the first left into Morton Road and the school is on the left hand side after a quarter of a mile.





Yateley Community Centre

School Lane Yateley Hampshire GU46 6NN Proceeding away from Camberley on the A30, turn right onto the A3272. From the A3272 (Reading Road), Yateley, turn into Hall Lane. Take the 2nd turning on the right (Firgrove Road), then 1st left into School Lane. The centre is on the left-hand side, after approximately 200 yards.

